## **PENTAX | Scanning System S-3180V** 3D laser measurement system


۲



## Incredibly Fast, Accurate and Easy-to-use



۲





### PEN-SCANNER-S3180V-brochure.indd 2-3

## **PENTAX** Scanning System S-3180V



## **ROTATING i – CAM**

The camera is fully embedded within the rotor, and therefore well protected against environmental influences. In order to achieve a perfect image quality, even under difficult lighting conditions, the camera provides full HDR panoramic images of up to 80 Mpixel per scan.

## **ROTATING MIRROR**

The rotating mirror is completely encapsulated and extremely well protected from the environment. This makes the scanner ideal for outdoor use. With a maximum rotation speed of 3,000 rev/min and a maximum scan rate of 1 million pixel/sec, it is possible to do complete panorama scans at a high resolution within extremely short time.

## INTEGRATED CONTROL PANEL

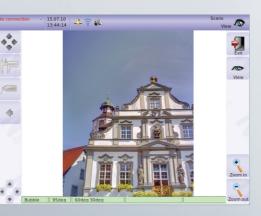
Due to the high-resolution colour display with integrated touch screen the scanner can be operated intuitively. The operating manual is available in the scanner menu.

## HIGH RESOLUTION COLOUR DISPLAY

It enables the user to display the data in various views immediately after scanning.



 $(\mathbf{h})$ 



In addition, simple measurement and navigation functions can be conducted in order to guarantee quality assurance already on-site.



## PENTAX Scanning System S-3180V



۲

## **USB PORTS**

The scanner has two USB ports for 32 GB flash drives which are integrated into sealed closure casings. This allows external data storage on removable devices. An external hard drive can also be connected to one of the USB ports.

## LEMO CONNECTIONS

In combination with the USB ports, the external LEMO connections are used for controlling accessories. Furthermore, external sensors like a GPS receiver can be connected. The submitted time stamps can be used to synchronize the scan data precisely and be fed into the scan data stream. Digital time-stamp output signals are available as well.

### CONNECTIONS FOR POWER SUPPLY AND DATA DOWNLOAD

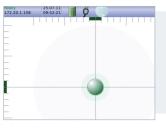
These connections are located in the lower scanner part.

## ETHERNET/W-LAN INTERFACE

The integrated W-LAN interface allows to command the scanner using a standard webbrowser (Internet Explorer, Mozilla Firefox, etc.) via the IP address.

## LASER PLUMMET

With the laser plummet, the instrument can be accurately positioned above a known physical coordinate.



## **DUAL-AXIS COMPENSATOR**

The built-in dual-axis compensator helps to improve the registration and supports geodetic measurement techniques, as free positioning. The dual-axis compensator is also used as a bubble level for horizontal set-up of the scanner.

## The colourful way to scan: colourfast, high dynamic and flexible.

S-3180V

The PENTAX Scanning System S-3180V sets new standards for 3D laser scanning. PENTAX Scanning System S-3180V is a high-end product deriving from the evolution of the most reliable phaseshift technology. The PENTAX Scanning System S-3180V is outstanding for its incredible speed and simple operation interface allowing extreme efficiency.

## LASER CLASS 1

The PENTAX Scanning System S-3180V with a wavelength of 1.5 µm complies to laser class 1(EN 60825-1) thus the laser beam is rated harmless.

## RANGE 187 METRES

Due to the wavelength and the approved ranging system, the device operates within a maximum range of 187 m. This long range is unique for phase technology laser scanners and a new field of applications.

## HIGH-SPEED 1 MILLION PIXEL/SECOND

With a maximum measurement rate of 1,016,027 pixel/sec the PENTAX Scanning System S-3180V is one of the fastest 3D laser scanners in the world.

## **RESOLUTION/OUALITY**

Four different quality levels can be combined with seven resolution sets at the extremely high measurement rate. Depending on the application or objective, the optimum configuration can be chosen. In this way, it is possible to keep a high density resolution even at great distances.

320° X 360° FIELD-OF-VIEW The extended 320° x 360° field-of-view yields maximum coverage.

## LIGHT AND COMPACT compact size: 170 x 286 x 395 mm (w x d x h).

## INTUITIVE OPERATING CONCEPT

operating concept.

## **OUICK-SCAN FEATURE**

The quick-scan button only needs to be pressed twice to start the pre-defined standard scan. The entire start phase takes only a few seconds.

## 100% STAND-ALONE

The stand-alone principle has been improved. The scan data can be stored on two removable USB flash drives and on an internal flash card. The colour display allows visual control of the scan with zoom and basic measuring functions.

## **HIGH OUALITY DATA**

The PENTAX Scanning System S-3180V distinguishes through highest precision in angle and distance measurement. The low noise level conserves highest quality of data even on difficult surfaces and long ranges. The typical high accuracy within millimeters can be achieved even at the highest data capture rates.

## ENCAPSULATED MIRROR

The laser beam is reflected by a rotating mirror which can reach a speed of up to 50 rev/ sec. This mirror is enclosed in a patented body with protective glass. A high degree of quality, robustness and durability is guaranteed.

## COMPLETELY INTEGRATED COLOUR CAMERA

A very low-noise colour CMOS camera has been installed in the rotor. The lens and camera type have been carefully selected to produce low noise and highquality images in any lightning environment. Sophisticated postprocessing algorithms yield HDR colour images for perfect colour even under the most dificult lighting conditions.

4



The PENTAX Scanning System S-3180V is very light: 9.8 kg. Another big advantage is its

The touch screen display, with an intuitive menu system offers the user a great deal of information and useful features, that are easy and clear to use because of the intuitive æ

## PENTAX Scanning System **S-3180V**

## Accessories

1 power cable

1 extension cable

1 license of Software LRC Elements

alignment to the scanner position.



The hard case ensures the safe storage of the accessories

PaperTarget 201

۲

For the registration of several scans in one project, there are various target types available.

The typical PaperTargets can also be employed with the PENTAX S-3180V.



The PENTAX Profi Targets can be rotated two-axially around the target centre for perfect



The PENTAX AutoTargets offer the fastest way of registration since they are automatically recognized in the scan by the software. Numbering also takes place automatically with the integrated code ring.

Whichever target is used, the software automatically recognizes the target centre to an accuracy of less than one pixel.

In addition, it is possible to include tachymetry data for georeferencing, and it is possible

to increase accuracy of registration through bundle adjustment.

quickly assemble and dismantle it. A dolly ensures maximum mobility.



The aluminium tripod is very light and easy to handle. Its stability gives suitability for various uses-. The quick-release clamps make it very easy to adjust the height and to

## **Technical Data**

Laser system

|         | Laser class                       | 1                     |
|---------|-----------------------------------|-----------------------|
|         | Beam divergence                   | < 0.3 mrad            |
|         | Beam diameter                     | Approx. 3.5 m         |
|         | Range                             | 187.3 m (unai         |
|         | Minimum distance                  | 0.3 m                 |
|         | Resolution range                  | 0.1 mm                |
|         | Data acquisition rate             | Max. 1.016 m          |
|         | Linearity error 1                 | ≤ 1 mm                |
|         | Range noise                       | Black 14 %            |
|         | Range noise, 10 m <sup>12</sup>   | 0.5 mm rms            |
|         | Range noise, 25 m <sup>12</sup>   | 1.0 mm rms            |
|         | Range noise, 50 m <sup>12</sup>   | 2.7 mm rms            |
|         | Range noise, 100 m <sup>123</sup> | 10 mm rms             |
|         | Temperature drift                 | Negligible            |
|         | Deflection unit                   |                       |
|         | Vertical system                   | Completely e          |
|         | Horizontal system                 | Device rotate         |
|         | Vertical field of view            | 320°                  |
|         | Horizontal field of view          | 360°                  |
|         | Vertical resolution               | 0.0004°               |
|         | Horizontal resolution             | 0.0002°               |
|         | Vertical accuracy 1               | 0.007° rms            |
|         | Horizontal accuracy <sup>1</sup>  | 0.007° rms            |
|         | Rotation speed                    | Max. 50 rps (3        |
|         | Deflection unit                   |                       |
|         |                                   |                       |
|         | Angle resolution                  | Pixel/360°            |
|         |                                   | horizontal & vertical |
|         | "preview" 4                       | 1,250                 |
|         |                                   |                       |
| 4       | "low"                             | 2,500                 |
| C. H.G. |                                   | 2,500<br>5,000        |

| cal system           | Completely encapsulated rotating mirror |
|----------------------|---|
| zontal system        | Device rotates about its vertical axis  |
| cal field of view    | 320°                                    |
| zontal field of view | 360°                                    |
| cal resolution       | 0.0004°                                 |
| zontal resolution    | 0.0002°                                 |
| cal accuracy 1       | 0.007° rms                              |
| zontal accuracy 1    | 0.007° rms                              |
| tion speed           | Max. 50 rps (3,000 rpm)                 |
|                      |   |
|                      |   |

Pixel/360° ontal & vertica 1,250 2,500 5,000 10,000 'high' "super high 20,000 40,000 ''ultra hiɑh' 100.000 melv hiał



**(b)** 



## Compact high-speed phase-based laser scanner with great precision, range and spherical field of view. Unique stand-alone concept with integrated battery and colour display with touch screen. Built-in dual-axis compensator and laser plummet.

| mm (at 0.1 n   | n distance) |            |
|----------------|-------------|------------|
| ambiguity in   | terval)     |            |
|                |             |            |
|                |             |            |
| nillion pixel/ | sec.        |            |
|                |             |            |
|                | Grey 37 %   | White 80 % |
|                | 0.4 mm rms  | 0.3 mm rms |
|                | 0.6 mm rms  | 0.5 mm rms |
|                | 1.2 mm rms  | 0.8 mm rms |
|                | 3.8 mm rms  | 2.0 mm rms |
|                |             |            |

|    | Scan duration                |                                |                              |                                 |
|----|------------------------------|--------------------------------|------------------------------|---------------------------------|
| al | Less<br>quality <sup>6</sup> | Normal<br>quality <sup>6</sup> | High<br>quality <sup>6</sup> | Premium<br>quality <sup>6</sup> |
|    |                              | 0:26 min                       |                              |                                 |
|    | 0:26 min                     | 0:52 min                       | 1:44 min                     |                                 |
|    | 0:52 min                     | 1:44 min                       | 3:22 min                     | 6:44 min                        |
|    | 1:44 min                     | 3:22 min                       | 6:44 min                     | 13:28 min                       |
|    | 3:28 min                     | 6:44 min                       | 13:28 min                    | 26:56 min                       |
|    |                              | 13:28 min                      | 26:56 min                    | 53:20 min                       |
|    |                              | 81:00 min                      | 162:00 min                   |                                 |
|    |                              |                                |                              |                                 |

## High Precision and Flexibility



۲

| Viscella | aneous |
|----------|--------|
|----------|--------|

| Dual-axis compensator    | Resolution: 0.001°  |
|--------------------------|---|
|                          | Measurement range: +/- 0.5°                                   |
|                          | Accuracy: < 0.007°  |
|                          | Selectable on/off   |
| Laser plummet            | Laser class: 2  |
|                          | Accuracy of plummet: 0.5 mm/1m                                |
|                          | Laser point diameter: < 1.5 mm at 1.5 m                       |
| Levelling display        | Electronic level in onboard display and LRC                   |
| Communication            | 1GB Ethernet/W-LAN  |
| Data storage             | Internal 64 GB flash card, 2 x 32 GB USB external flash drive |
| Data transmission        | Ethernet or USB 2.0   |
| Integrated control panel | Touch screen with colour display                              |
| Interfaces               | 2 x USB, LEMO 9-pin und LEMO 7-pin connections for            |
|                          | and external sensors like GPS, odometer, etc.                 |

### 

| Power supply      |   |
|-------------------|---|
| Input voltage     | 24 V DC (scanner) ; 100 – 240 V AC (power unit) |
| Power consumption | < 65 W (on average)                             |
| Operating time    | > 3 h (internal battery)                        |

### Ambient conditions

| Operating temperature | -10 °C +45 °C  |
|-----------------------|--|
| Storage temperature   | -20 °C +50 °C  |
| Lighting conditions   | Operational in all conditions, from sunlight to darkness |
| Humidity              | Non-condensing   |
| Protection class      | IP 53  |

### Dimensions and weights

| j                      |                    |  |
|------------------------|--------------------|--|
| Scanner                |                    |  |
| Dimensions (w x d x h) | 170 x 286 x 395 mm |  |
| Weight                 | 9.8 kg             |  |
| Battery                |                    |  |
| Dimensions (w x d x h) | 170 x 88 x 61 mm   |  |
| Weight                 | 1.2 kg             |  |
| AC power unit          |                    |  |
| Dimensions             | 35 x 67 x 167 mm   |  |
| Weight                 | 0.54 kg            |  |

### HDR camera

focus area

### Panorama compilation

| Image count for panorama  | 42          |
|---------------------------|-------------|
| Recording time (depend on | ca. 3:30 mi |
| the environment exposure) |             |
| Panorama resolution       | ca. 80 MPix |

Detailed explanation on request
Data rate 127,000 pixel/sec (equivalent to "high resolution / high quality"

scan), 1 Sigma range noise, unfiltered raw data, in high power mode 8. All values extrapolated

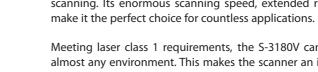
1 m - o

- 4. Resolution not recommended for exact measurements, only for
- positioning higher resolution scan selections!
- 5. Only recommended for scan selections because of the enormous amount of data
- 6. Doubling ("less quality") or halving ("high quality") the data rate (pixel/ Doubling ("less quality") or haiving ("high quality") the data fate (pixel/ sec) theoretically increases the range noise on each pixel by 40% ("less quality") or decreases it by 40% ("high quality"), compared to "normal quality". Depending on the roughness of the surveyed surface, in the field this difference might result less, especially when scanning objects with a bright surface at short distances, e.g. indoors.



۲





your daily work.

Due to the laser scanner's low weight and unique stand-alone concept, it can also be employed in areas difficult to access like industrial plants or forests. Having the protection class IP 53 means that the device is protected against splash water and dust.

The extremely fast scanner makes it possible to work efficiently on-site. Scans can be completed in very short time, depending on the requirements.

At the scene of an accident, for example, all the relevant data can be gathered very quickly without interrupting the work of the police or rescue teams. Downtimes of production plants can similarly be reduced to a minimum.

The S-3180V can also take colour images without any set-up times.

Town hall Wangen in Allgäu in 3D view

Photo-realistic coloured scan with the i-Cam of the townhall Wangen





## The new PENTAX Scanning System S-3180V is highly precise, reliable and flexible. These improvements can be appreciated in

The technical specifications of the S-3180V set new standards in the field of 3D laser scanning. Its enormous scanning speed, extended range of 187 m and low weight

Meeting laser class 1 requirements, the S-3180V can be used without restriction in almost any environment. This makes the scanner an interesting option from heritage even to busy environment applications.

## PENTAX Scanning System S-3180V

## **Integrated i-Cam**

The PENTAX Scanning System S-3180V has always been known for its outstanding laser scanners worldwide. It has always been our goal to acquire data as fast as possible with a maximum of data-quality and a minimum of user effort.

These objectives have guided the development of the S-3180V. The integrated camera works very well in all environments. One focus is to always provide realistic panoramas. To make the operation as user friendly as possible, the i-Cam is fully integrated into the S-3180V.

## HIGH DYNAMIC RANGE TECHNIQUE (HDR)

At each position, several images with different exposure times are taken (called bracketing).

The HDR image is generated from an exposure series, and therefore more lifelike than a single recorded image with only one exposure time.

## SCANNING PROCESS

While scanning the user only selects the i-Cam. No further adjustments have to be made.

## GENERATING COLOUR-SCANS

The generation of colour scans is realized within our software LaserControl. A special HDR method has been developed for the i-Cam. This method yields a high dynamicrange-image directly from the input images.

To colourize one panoramic laserscan, 42 HDR images are generated and stitched to a complete HDR panorama. HDR image processing and colour mapping to laserscans are performed fully automatically for the entire project in batch processing.

### Photo-realistic forest image with i-Cam




## **Applications**



3D point cloud of a burnt restaurant



BubbleView<sup>®</sup> in LFM



Cave paintings in Wadi Sura

۲

4



### **INSURANCE**

The high resolution allow the S-3180V to "freeze" scenes rapidly for later analysis and in extraordinary quality. In this case, the data serves mainly for preserving evidence and documenting damage. This leads to great time savings for accident reconstruction and many other insurance purposes.

### **INDUSTRY**

S-3180V extreme speed reduces downtimes of industrial plants to a minimum. The high level of detail facilitates modeling of extraordinary accuracy. This enables a subsequent comparison between the revamp design and the as-built site. The scanner can also operate in a temperature range of -10 °C to +45 °C.

## ARCHAEOLOGY

The S-3180V is the perfect choice on archaeological sites. Large areas can be mapped with only one or two scans, resulting in detailed three-dimensional true-scale models. The integrated i-Cam can be used to capture colour information. Compared to conventional methods, much time can be saved. Unrivaled levels of precision can be achieved.



## **Applications**

## LaserControl Software



Photo-realistic scan of a old bridge with the HDR Cam



Coloured scan with the integrated HDR Cam



Helicopter crash Regional CID Baden-Württemberg

## CULTURAL HERITAGE

The PENTAX Scanning System sets an impressive record in this field because of its contact-free, and above all rapid measuring ability. This reduces costs tremendously in comparison to traditional measurement systems. The integrated i-Cam enables the whole point cloud to be coloured, which gives a photorealistic impression of a scan with a high level of detail.

4

### ARCHITECTURE

The 3D phase based laser scanner S-3180V enables a detailed condition and damage assessment of the current status of a building or complex structure and its surroundings. From the 3D data it is easy to create 2D floor plans or views of the object to plan building or conversion projects.

## FORENSIC SCIENCE

The decisive advantage of the S-3180V in forensics is the immense speed. The crime scene can be documented holistically without interfering with the running investigation. The high resolution enables to capture even inconspicuous details being preserved as evidence.

# according to your needs.

ofession PLUS

## COLOUR

An ideal starting point for visualising objects is obtained by combining 3D data with digital photography. The documentary value of the colour data is important for many applications. The colour images are projected onto the point clouds and provide a photographic impression of the object in 3D.



LaserControl provides all necessary tools to manage your scan jobs efficiently. It is a unique software solution with complete workflow from data capturing to delivery. Three different software packages are available for getting the ideal solution

LaserControl Elements is the freedom to view and browse your point cloud data without any cost. Besides checking the accuracy status of the device callibration, basic measurement functions are implemented. Furthermore it is the key to access and operate all products of the entire PENTAX Scanning System family.

LaserControl Professional is the standard solution for common use with every laser scanner of the PENTAX Scanning System. A suite of filters allow differentiated preprocessing of scan data and are the key to a highly accurate registration. By adding colour information with the included colour module the scan data is ready for post-processing through a wide range of export formats. Naturally all LaserControl Element features are included. In addition the Kinematic function gives extended usability for profiling applications.

LaserControl **Professional PLUS** provides extended functions for registration, additional data visualisation and project management tools. Both Cloud-to-Cloud and Plane-to-Plane registration decrease the need for targets dramatically. Saving time in the field and in the office are striking benefits of these future orientated registration tools. Furthermore fly throughs can be generated, simulated and saved. Your static imagery can be rectified and printed to scale. The relocation of misplaced data with the mirror filter is the right tool to bring your point clouds to perfection. Finally the linktool offers you best usability for project management.

## FORENSICS

The forensics module is a clientspecific product design that also equates the high requirements from the German police. Using 3D data enables investigators to visualise the crime scene and adjust the storyline.

## **IMPORT/EXPORT**

A great variety of import and export formats are supported by LaserControl. As well as many ASCIIbased exchange formats, the new binary stand ard formats OSF, PTG and ASTM-E57 can also be used for export.

## **PENTAX** Scanning System S-3180V

## LFM Software



LFM is hardware and software vendor neutral. It accepts data from all 3D laser scanners and exports to 3D integrated plant design systems CAD and Review platforms.

Whether you are a service provider looking for fast database generation, an owner operator looking for an effective asset management tool, or a designer working on the latest process plant for a major oil and gas multinational company, the use of LFM Software brings business benefits to brownfield and as-built documentation projects.

LFM software users can benefit from an open system without compatibility restriction. LFM aims to be neutral on both ends: neutral with respect to capture devices and neutral with respect to CAD and modelling technologies. Surveyors and service providers can use LFM to create any number of CAD deliverables. Engineering companies and Owners/Operators can work with LFM laser scan data in CAD packages from Autodesk, AVEVA, Bentley, Intergraph or VR Context.

LFM is compatible with the latest PENTAX Scanning System generation and also

accepts 3D laser scan data from previous generations and other hardware systems. This

has cost saving implications for LFM customers. If the hardware system changes, the

LFM is driven by the BubbleView<sup>®</sup>. Make annotations and measurements, create 3D models and view clashes in the BubbleView<sup>®</sup>.



LFM is a powerful 3D laser scanning software package, which is relevant throughout the laser data and asset lifecycle.

software solution does not, avoiding expensive switching costs.

## THE LFM SUITE

### LFM Register

LFM Register<sup>™</sup> allows users to take raw data from individual 3D laser scanning positions and bring them together into a fully co-ordinated framework faster and more efficiently than any other package.

## LFM Server


Bring laser scan data into any number of leading CAD packages. Create a database containing an unlimited number of high resolution scans using Infinite Core™ technology. Automatically detect clashes between a CAD design and as-built laser scan data.


## LFM NetView

LFM NetView provides users with comprehensive and easy-to-use tools to help projects collaboration even when multiple users are in different part of the world.

### LFM Modeller

Rapidly produce 3D CAD models from as-built laser scan data with only a few clicks, and export their intelligent 3D model creations into a wide range of target CAD systems.





۲

۲

TI Asahi Co., Ltd. International Sales Department 4-3-4 Ueno Iwatsuki-Ku, Saitama-Shi Saitama, 339-0073 Japan Tel.: +81-48-793-0118 Fax. +81-48-793-0128 E-mail: International@tiasahi.com

Your Official Pentax Dealer

www.pentaxsurveying.com/en/





CE marking assures that product complies with requirements of the EC ctive for safety.



Japan Surveying Instrument Manufactures Associ Member symbol of the Japan Surveying Instruments Manufacturers' Association representing the high quality surveying products.

۲